

P1	FOR APPROVAL	RXT	01.02.21	СТ
<u> </u>	·			

FOR APPROVAL



		PROJECT
APPROVED RXT	DATE	MF
CHECKED RXT	DATE	
DESIGNED BY		PLAN
DRAWN BY CT		L
CAD FILE G:\ISC00168 1 Plans\ISC0016	44 Calderwood Road\ACAD\Civil\10 - Zoning 8-10-C309.dwg	CALDERWO
scale 1:2000	SHEET No.	


	ZONE E3 'ENVIRON	MENTAL MANAGEMENT'
	ZONE RU1	'PRIMARY PRODUCTION'
	ZONE R1 'GENERAL	RESIDENTIAL'
	ZONE R2 'LOW DEN	SITY RESIDENTIAL'
	ZONE R3 'MEDIUM D	DENSITY RESIDENTIAL'
	ZONE RE1 'PUBLIC R	ECREATION'
	A1 PLOT 0 20 40 60 40 20	A3 PLOT
MEADOW VIEWS LANNING PROPOSAL LOT 2 DP651377	DRAWING TITLE POSSIBLE FUTURE LAND ZONING	
WOOD ROAD, CALDERWOO	D PROJECT NO. ISC00168-10	DRAWING No. AMDT

LEGEND

PLANNING PROPOSAL EXTENTS

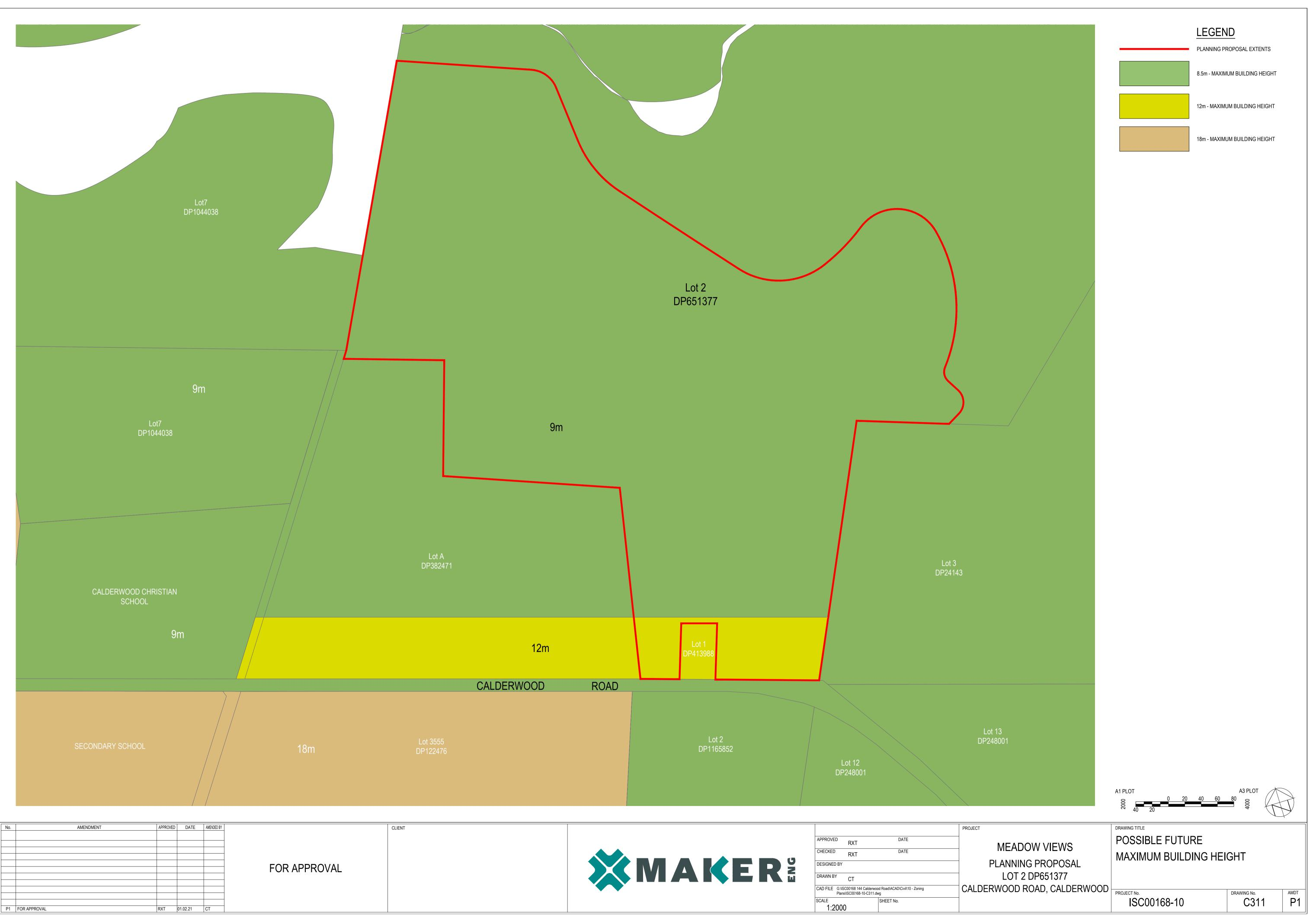
ZONE B4 'MIXED US'E'

ZONE E2 'ENVIRONMENTAL CONSERVATION'



P1	FOR APPROVAL

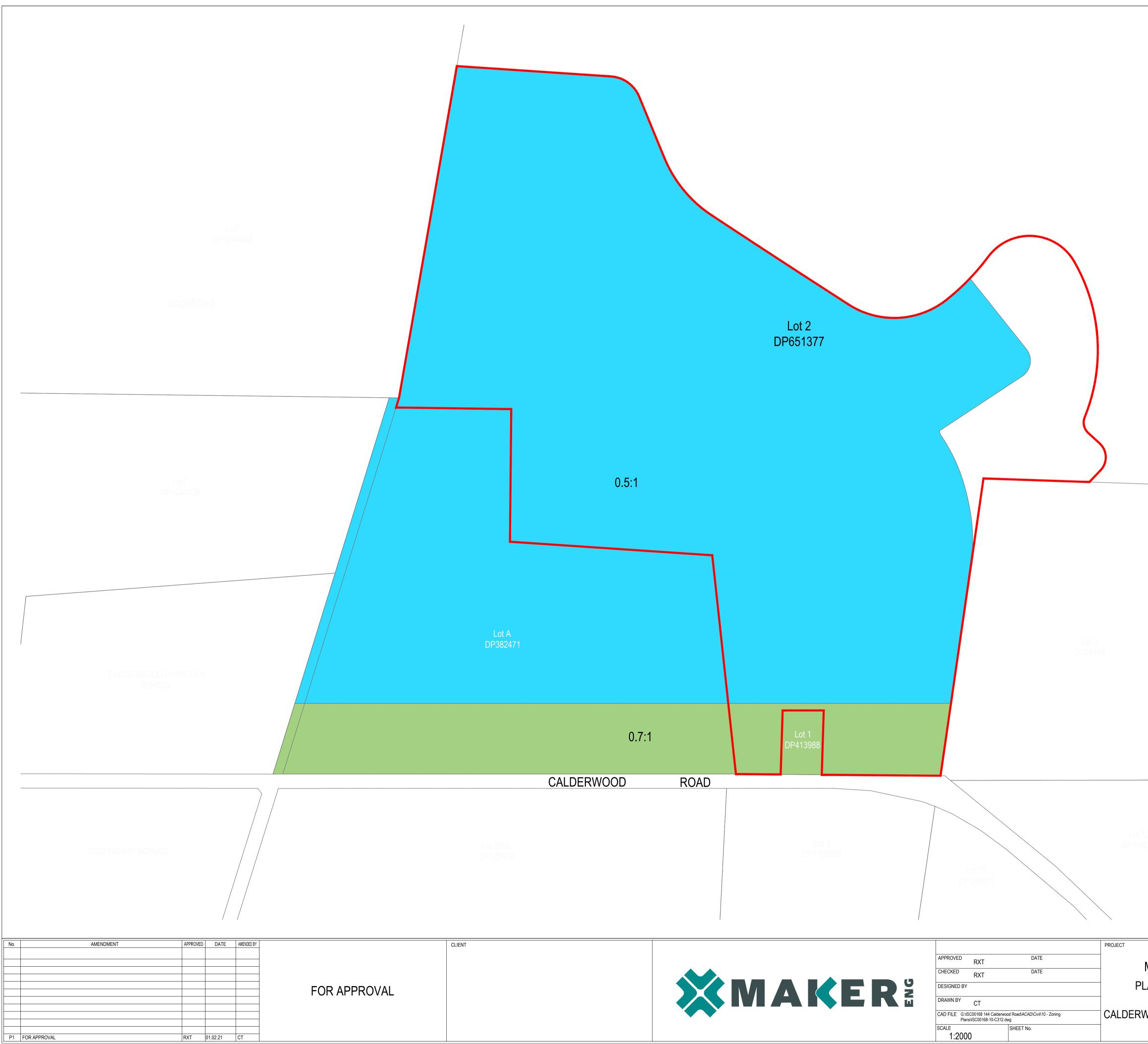
			PROJECT
APPROVED	RXT	DATE	MF
CHECKED	RXT	DATE	
DESIGNED BY			PLAN
DRAWN BY	СТ		L
	000168 144 Calderwoo ISC00168-10-C310.dv	od Road\ACAD\Civil\10 - Zoning wg	CALDERWO
scale 1:2000		SHEET No.	



				FOR APPROVAL
D1	DVT	01 02 21	СТ	



		PROJECT
APPROVED RXT	DATE	MF
CHECKED RXT	DATE	
DESIGNED BY		PLAN
DRAWN BY CT		L
CAD FILE G:\ISC00168 144 Calde Plans\ISC00168-10-C3		CALDERWO
scale 1:2000	SHEET No.	



			PROJECT
APPROVED	RXT	DATE	MF
CHECKED	RXT	DATE	
DESIGNED BY			PLAN
DRAWN BY	СТ] L(
	C00168 144 Calderwoo ISC00168-10-C312.dv	od Road\ACAD\Civil\10 - Zoning vg	CALDERWO
SCALE		SHEET No.	
1:2000			

ARAWING TITLE POSSIBLE FUTURE	\mathcal{P}
ANNING PROPOSAL LOT 2 DP651377 OOD ROAD, CALDERWOOD	
Discoult PROJECT №. Drawing №. ISC00168-10 C312	P1

LEGEND

PLANNING PROPOSAL EXTENTS

0.5:1 - MAXIMUM FLOOR SPACE RATIO

0.7:1 - MAXIMUM FLOOR SPACE RATIO